Scarsdale Strategic Mobility + Placemaking Plan

Working Group #1 April 4, 2022



Agenda



- Visioning
- Placemaking
 - Boniface Circle
 - Dine in the 'Dale Tent
- Mobility
 - Popham Road
 - Sprague Road
- What's Next



Visioning







- Activated spaces for gathering for all ages
- Emphasis on sustainability
- Improving multimodal connectivity to parks and surrounding neighborhoods
- Improved safety and traffic circulation









Top Priorities of Participants


- Activated spaces for gathering for all ages
- Emphasis on sustainability and aesthetics
- Improving multimodal connectivity to parks and surrounding neighborhoods
- Improved safety and traffic circulation

Placemaking



Place Quality














Innovation















Boniface Circle



- Heart-center
- Prominence (physical & cognitive)
- Movable seating
- Offers shade
- Holiday displays
- Green / vegetation



Boniface Circle



- Disconnected
- Small
- Poor vehicle circulation
- War memorial hidden
- Undefined purpose



FHIstudio

Dine in the 'Dale Tent - Strengths

- Community gathering space
- Supported by businesses
- Increased demand for programming
- Created regional recognition
- Destination



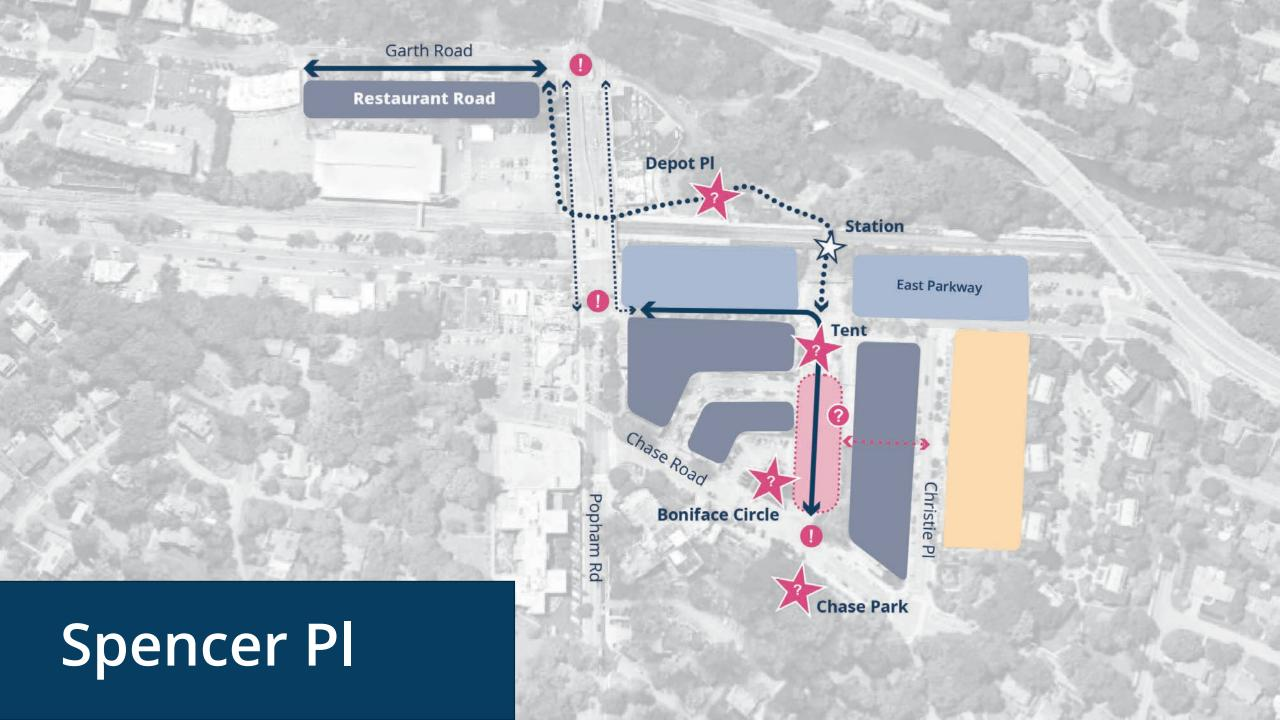
FHI studio

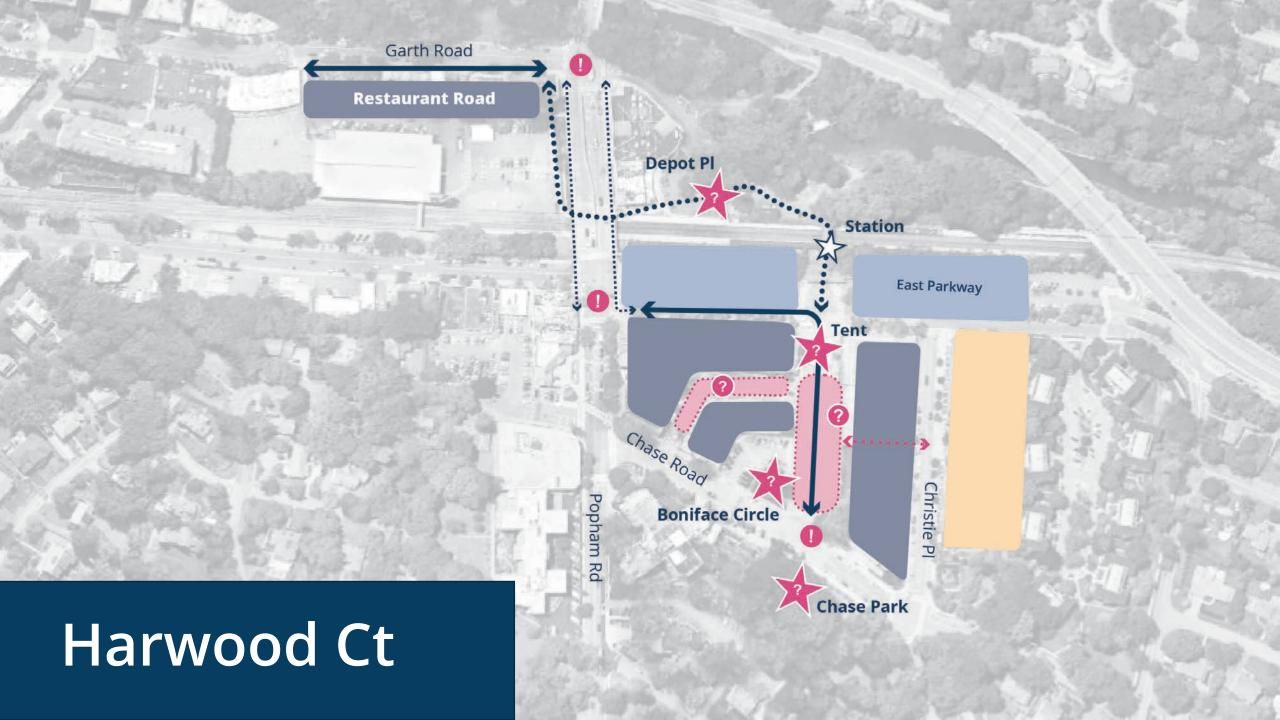
Dine in the 'Dale Tent - Challenges

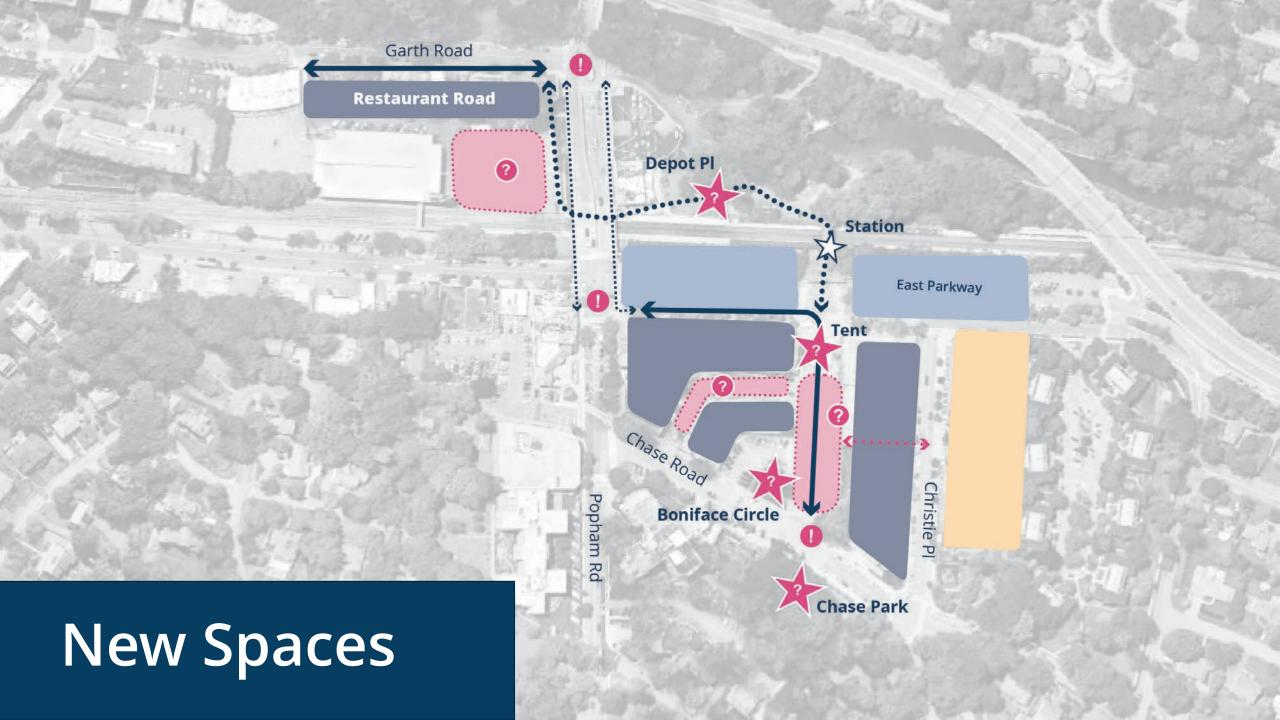
- Can feel too enclosed
- 12 parking spaces lost
- Traffic circulation impacts
- Not permanent
- Not great in cold weather















- 1. Connect East and West Village Center
- 2. Reinforce Village Center East's core
 - a) Train Station to Chase Park along Spencer Place
- 3. Identifying more, new, and different community spaces
- 4. Exploring road closures and pedestrian priority streets
- 5. Making the Downtown more attractive


Mobility







- High vehicle speeds
- Confusing lane alignment
- Bridge design
- Lack of bike access
- Lack of gateway infrastructure
- Long wait time for pedestrians







- Leading pedestrian intervals (LPIs)
- Potential for road diet / lane adjustments
- Intersections Improvements:
 - Depot Place
 - East Parkway
 - Chase Road





Sprague Road - Challenges



- Vehicle speeds
- Rolling stops
- Roadway width
- Topography
- Curb radii
- Visibility







- Traffic volumes
- Street residential in nature
- Attractive landscaping

















What's Next



What's Next



- Website
- Data Analysis Phase
 - Data Analysis Memo (including drone results)
 - Working Session #2 (May)
 - Virtual Workshop (June)